THE VILLAGE

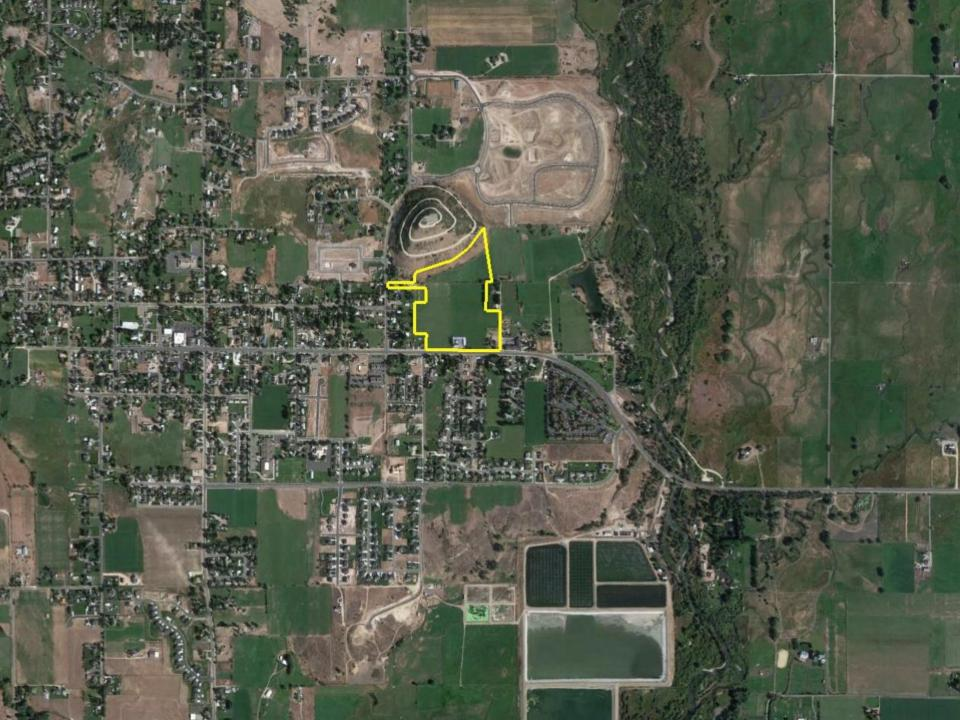
MASTER PLAN AMENDMENT

LAND USE SUMMARY

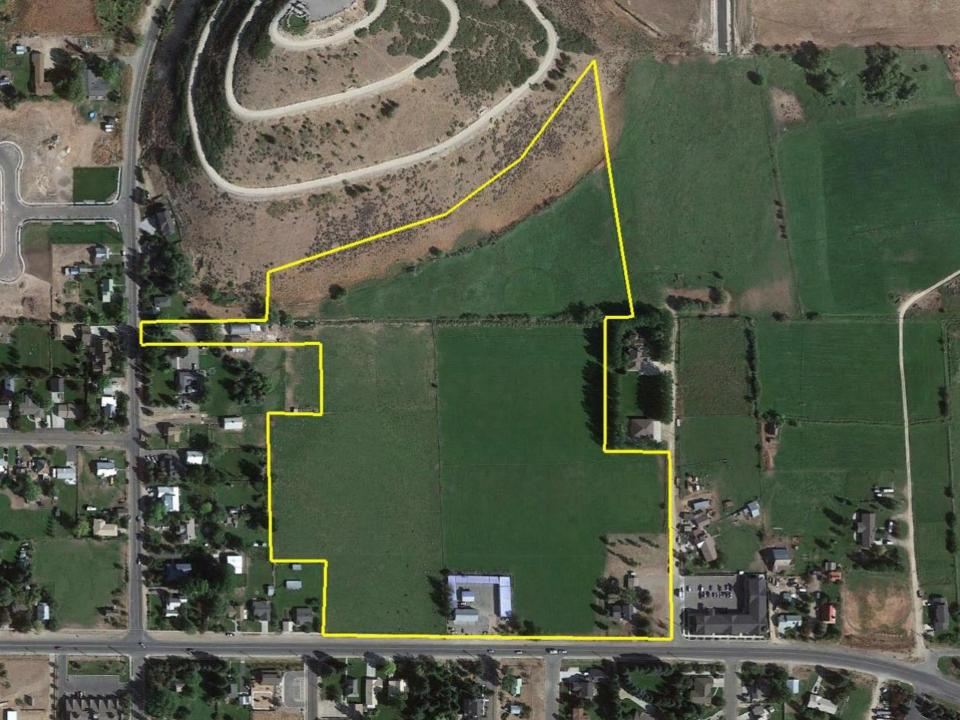
- 27.47 acres total, 8.81 acres of open space
- C-2 zone
- 44,128 square feet of commercial space
- 143 dwellings
- 5 phases
- Private roads
- Sensitive lands
 - Slopes 25% and greater

MASTER PLAN REQUIREMENTS

- General feasibility
- Water rights
 - Held in escrow by the City before the master plan agreement is recorded
- Roads/traffic circulation
- Sensitive lands protection
- Open space









SENSITIVE LANDS NOTES

LANDSLIDES
THE LANDSCLIDE HAZARD POTENTIAL ON THE PROPERTY IS LOW PER THE MIDWAY CITY
LANDSLIDE AND PROBLEM SOIL MAP CONTAINED IN THE CITY GENERAL PLAN

SHALLOW GROUND WATER
THE PROPERTY DOES NOT CONTAIN SHALLOW GROUND WATER PER MAP 26 OF THE GENERAL
PLAN. PLEASE SEE THE GEOTECHNICAL REPORT FOR MORE INFORMATION.

SPRINGS, STREAMS OR SEEPS, NO SPRINGS, STREAMS OR SEEPS HAVE BEEN FOUND ON THE PROPERTY.

ALLUVIAL FANS NO ALLUVIAL FANS ARE FOUND ON THE PROPERTY PER MAP 26 OF THE WASATCH COUNTY GENERAL PLAN.

 $\begin{array}{l} {\hbox{FLOOD HAZARDS}} \\ {\hbox{THERE ARE NO 100 YEAR FEMA FLOOD HAZARDS ON THIS PROPERTY PER FEMA MAPS.} \end{array}$

WETLANDS NO WETLANDS ARE ON THE PROPERTY PER THE NATIONAL WETLANDS INVENTORY PUBLISHED BY THE US 15H AND WILDLIFE SERVICE.

<u>FAULT_LINES</u>
NO FAULT LINES CROSS THE PROPERTY PER MAP 26— FLOOD HAZARDS, EARTHQUAKE HAZARDS AND PROBLEM SOILS OF THE WASATCH COUNTY GENERAL PLAN.

SECTION STROVAL

SENTING HAS PEED BILL BE DISTURBED FOR CONSTRUCTION OF HOMES, COMMERCIAL BULDINGS,
ROADS AND PARKING, TOPSOL WILL BE STORED FOR USE ON SITE EXCESS SOL MATERIALS TO
BE DISPOSED OF, TREES ON MEMORIAL HILL WILL BE PRESERVED, TREES ALONG THE NORTH
DITCH BANK WILL BE REMOVED AND DISPOSED OF.

WATER QUALITY
STORM WATER RUNOFF WILL BE COLLECTED AND RETAINED ON SITE. STORM WATER POLLUTION
PREVENTION MEASURES WILL BE INSTALLED DURING CONSTRUCTION. MEASURE INCLUDE SLT
FENCING, STABILIZED CONSTRUCTION ENTRANCE AND INLET PROTECTION.

LEGEND

NON-BUILDABLE AREA (25%+ SLOPES)

---- EXISTING FENCE



LUSTER

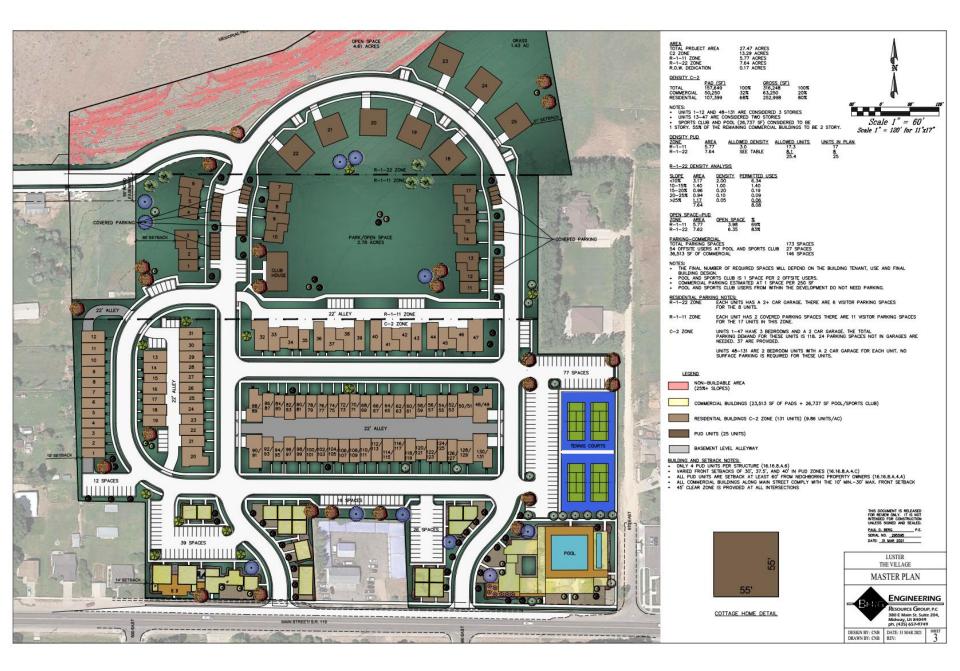
THE VILLAGE

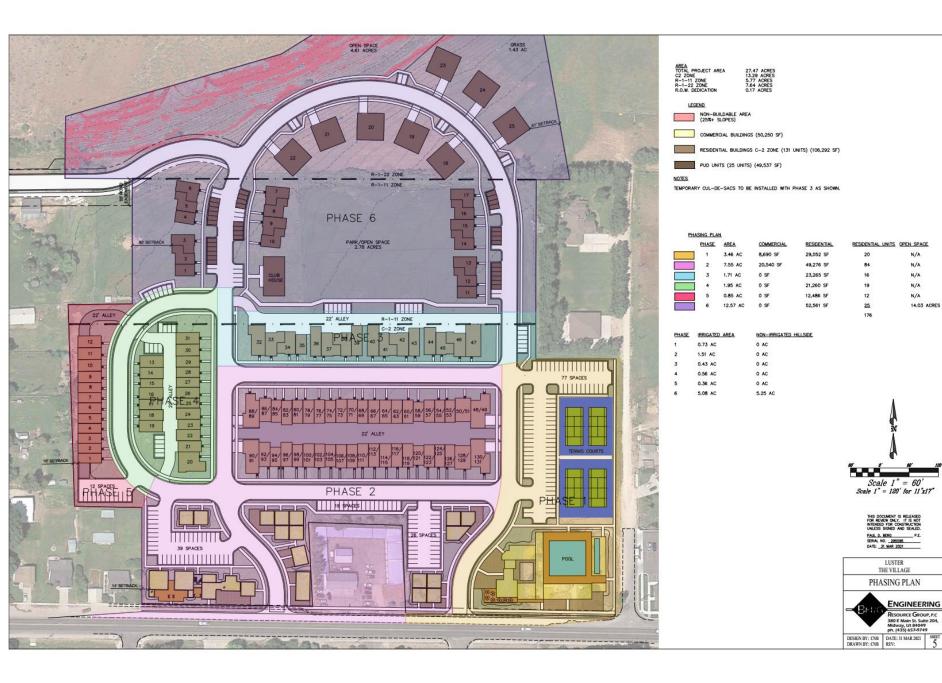
SENSITIVE LANDS MAP



PAUL D. BERG SERIAL NO. _295595 DATE: 4 OCT 2021

DESIGN BY: PDB DATE: 4 OCT 2021 DRAWN BY: DEJ REV:







AREA TOTAL PROJECT AREA 27.47 ACRES R.O.W. DEDICATION ON MAIN 0.18 ACRES

GROSS BUILDING AREA

83,184 SF 242,731 SF 162,822 SF 79,909 SF 325,915 COMMERCIAL RESIDENTIAL (TOTAL)
RESIDENTIAL 2 STORY
RESIDENTIAL ABOVE GARAGE TOTAL GROSS BUILDING

COMMERCIAL PARKING TOTAL PARKING SPACES

189 SPACES

PARKING CALCULATIONS: TOTAL GROSS COMMERCIAL NET USEABLE COMMERCIAL AREA WITHOUT POOL PER ARCHITECT 48,198 SF

PARKING RATIO = 48.198 SF = 1 SPACE FOR 255 SF 189 SPACES

NOTES:

THE FINAL NUMBER OF REQUIRED SPACES WILL DEPEND ON THE BUILDING TENANT, USE AND FINAL BUILDING DESIGN.

RESIDENTIAL PARKING NOTES:

• EACH RESIDENTIAL UNIT HAS A 2 CAR GARAGE. THERE ARE ALSO 72 OUTDOOR PARKING SPACES IN THE RESIDENTIAL AREA.

• PLAN HAS A TOTAL OF 358 PARKING SPACES.

PARKING CALCULATIONS TOTAL UNITS 3 BEDROOMS

143 143X2.5 = 358 SPACES (REQUIRED)

143X2 = 286

PARKING SPACES PROVIDED GARAGES ON SITE PARKING TOTAL 72 358 SPACES (PROVIDED)

LEGEND

NON-BUILDABLE AREA (25%+ SLOPES)

COMMERCIAL BUILDINGS

RESIDENTIAL UNIT

RESIDENTIAL GARAGES

LANDSCAPE AREA

REVISION NOTE — 29 OCT 2021; COMMERCIAL BUILDINGS PAD, GROSS AND NET USEABLE SQUARE FOOTAGES HAVE BEEN UPDATED BY ARCHITECT.



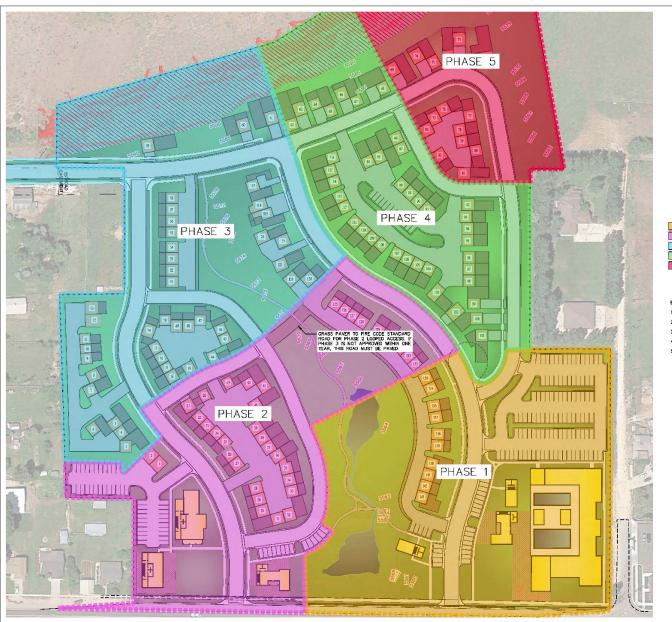
THIS DOCUMENT IS RELEASED FOR REVIEW ONLY. IT IS NOT INTENDED FOR CONSTRUCTION UNLESS SIGNED AND SEALED.

PAUL D. BERG P.E. SERIAL NO. _295595 DATE: _29 OCT 2021



REVISED MASTER PLAN

DESIGN BY: PDB DATE: 4 OCT 2021 DRAWN BY: DEJ REV: 29 OCT 2021





Pi	PHASING PLAN						
	PHASE	AREA	COMMERCIAL	RESIDENTIAL	RESIDENTIAL UNITS	OPEN SPACE	
	1	6.55 AC	25,045 SF	11,065 SF	10	1.94 ac	
	2	5.70 AC	11,285 SF	34,383 SF	35	1.23 ac	
	3	6.64 AC	0 SF	46,486 SF	43	2.28 qc	
	4	4,59 AC	0 SF	50,251 SF	40	0.57 oc	
	5	3.99 AC	0 SF	18.643 SF	15	2.69 oc	
		27.47 AC	36,330 SF	160,828 SF	143	8.81 ac	

PHASE	IRRIGATED AREA	NON-IRRIGATED HILLS
1	3.16 ac	O oc
2	2.20 ac	O oc
3	2.28 ac	1.13 ac
4	1.79 oc	0.52 ac
5	1.68 oc	1.35 ac
	11.09 ac	3.00 ac



SCALE: 1"=60"

LUSTER THE VILLAGE PHASING PLAN



DESIGN BY: MDB DATE: 4 OCT 2021 DRAWN BY: DEI REV:



AREA TOTAL PROJECT AREA 27.47 ACRES OPEN SPACE - IRRIGATED 5.81 ACRES OPEN SPACE - NON-IRRIGATED 3.00 ACRES OPEN SPACE - TOTAL 8.81 ACRES

LEGEND

NON-BUILDABLE AREA (25%+ SLOPES)

COMMERCIAL BUILDINGS RESIDENTIAL UNIT

GARAGE

OPEN SPACE (IRRIGATED)

OPEN SPACE (NON IRRIGATED)

OPEN SPACE NOTE:

ALL OPEN SPACE IS A MINIMUM OF 100 FEET IN WIDTH PER MIDWAY CITY STANDARDS.

THIS DOCUMENT IS RELEASED FOR REVIEW ONLY. IT IS NOT INTENDED FOR CONSTRUCTION UNLESS SIGNED AND SEALED.

PAUL D. BERG P.E. SERIAL NO. 295595 DATE: 4 OCT 2021



SCALE: 1"=100'

LUSTER THE VILLAGE

OPEN SPACE PLAN



DESIGN BY: PDB DATE: 4 OCT 2021 DRAWN BY: DEJ REV:




PLANT SCHEDULE

IREES	Q1Y COMMON BOTANICAL NAME		CUNI	CAL	PIZE
	33	Autumn Blaze Maple / Azer freemanii 'Autumn Blaze'	888	2° Cal	
3	88	Canada Red Chokecheny / Prunus virginiana 'Canada Red'	888	2° Cal	
	4	Eastern Cottonwood Slouxland / Populus deltoldes "Slouxland"	B&B	2.5° Cal	
0	61	Spring Snow Crab Apple / Malus x 'Spring Snow'	B&B	2" Cel	
	5	Weeping Willow / Salix babylonica	888	2º Cal	
EVERGREEN TREES	OTY	COMMON / BOTANICAL NAME	CONT	CAL	SIZE
0	11	Colorado Spruce / Picea pungens	BAB		8-10
GROUND COVERS	QTY	COMMON / BOTANICAL NAME	CONT		
	483,080 af	Kentucky Bluegraes / Poe prateneie	sod		
MULCH	QTY	COMMON / BOTANICAL NAME	CONT		
	11,258 af	4" Wood Mulch / 4" Wood Mulch	Mulch		

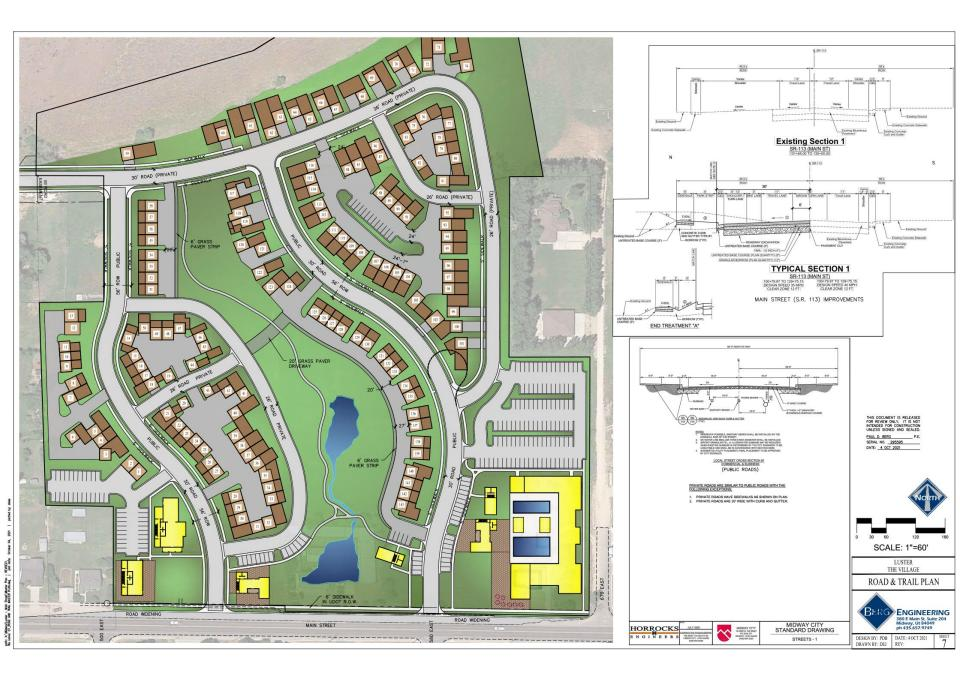
LEGEND

RESIDENTIAL BUILDINGS



FAUL B. BENG SERIAL NO. 283395 CATE: 4 DOT 2021





DISCUSSION POINTS

- Water Rights
- Traffic Study
- Alley Access
- Open Space
 - 8.32 acres required; 8.81 acres provided
- Sensitive Land
- Public Participation Meeting
 - Held on October 11, 2021

DISCUSSION POINTS

- Trails and Sidewalks
- Architecture Theme
- Parking
 - 189 commercial
 - 358 residential
- Required Commercial Square Feet
 - 44,128 provided (ground level)

DISCUSSION POINTS

- Setbacks
- Height of structures
- Transient Rental Overlay District
- One Property Owners' Association
- Geotechnical Reports
- Snow Removal
- Trash Pickup

DISCUSSION ITEMS

- Mixed use a conditional use. Reasonable conditions may be required in the preliminary and final approvals of each phase.
- Phases 3, 4, and 5 cannot be recorded until the correct ratio of commercial has been built to allow for the residential to be approved.
- Landscaping The commercial areas of Phases 1 and 2, which front Main Street, must either be in agricultural production or landscaped, even in areas where future buildings will be located. The landscaping may be minimal with grass and an irrigation system, but they will need to be kept orderly and maintained.

WATER BOARD RECOMMENDATION

- The Water Advisory Board as approved an estimated 166.6 acre-feet will need to be held by the City in escrow before the master plan will be recorded.
 - The required water will be tendered to the City, per phase, before the recording of each plat.

PLANNING COMMISSION RECOMMENDATION

- Motion: Commissioner Whitney: I make a motion that we recommend approval of the master plan amendment for The Village. The proposed revised plan is a mixed-use development that contains both commercial and residential uses. The proposal includes 44,128 square feet of commercial space in multiple buildings, 143 dwellings, park, and trails, to be developed in five phases. The master plan is on 27.47 acres and contains 8.68 acres of open space. The property located at 541 East Main is in the C-2 zone. We accept the staff findings and the proposed five conditions. Also, including a sixth condition of having the required parking plan resolved before going to City Council.
- Seconded: Commissioner Ream
- Chairman Nicholas: Any discussion on the motion?
- Chairman Nicholas: All in favor.
- Ayes: Commissioners: Ream, Whitney, Wardle and Garland
- Nays: None
- Motion: Passed

POSSIBLE FINDINGS

- The proposal will benefit the City financially by creating a greater tax base.
- The proposal may help the City better comply with State requirements regarding the ability to collect resort tax depending on the number of units that are rented on a short-term basis.
- The developer has provided a parking stall plan that does comply with residential code requirements.
- The proposal does appear to comply with the requirement of 20% commercial square feet required by the mixed-use code
- Groundwater must be addressed to assure the below grade parking areas and basements are feasible.

PROPOSED CONDITIONS

- 1. Piezometers are installed in multiple areas of the development to monitor water levels over the next few years, especially in the areas of phases 2-5. The piezometers will provide information regarding the water table over multiple years. This will give information regarding the ability to develop future phases. If the water table is a problem for some phases, then the master plan will need to be amended to continue to comply with code requirements.
- 2. The timing of required off-site improvements are established and included in the master plan agreement.

PROPOSED CONDITIONS

- 3. All private road rights-of-ways must have a dedicated public access easement
- 4. Phases 4 and 5, which are completely residential, are not allowed to submit for preliminary approval until the correct ratio of commercial square feet has been built for each phase. 60% of the required commercial would need to be built to submit for preliminary approval of phase 4 and 80% of the required commercial would need to be built to submit for the preliminary of phase 5.
- 5. The commercial areas of Phases 1 and 2, which front Main Street, must either be in agricultural production or landscaped, even in areas where future buildings will be located. The landscaping may be minimal with grass and an irrigation system, but they will need to be kept orderly and maintained.