


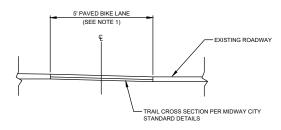
# FIGURE 4-1

## **MIDWAY CITY**

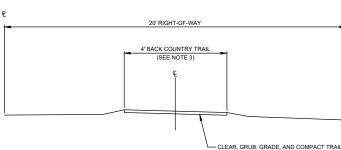
## TRAIL SYSTEM **MASTER PLAN**

#### LEGEND

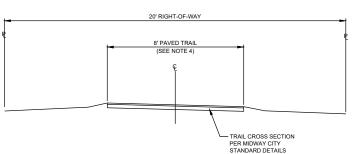




### PROPOSED 5' HARD SURFACE PAVED BIKE LANE



#### PROPOSED 4' NATURAL SURFACE BACK COUNTRY TRAIL



PROPOSED 8' HARD SURFACE PAVED TRAIL



ID Trail Group

500 South

MH Memorial Hill

North Center St.

970 South 100 North

Pine Canyon

Snake Creek

SN 600 North

200 East

200 South TW 250 West WB West Bench WS Warm Spring Dr. 200 North 2W | 200 West

400 East

Remund Farms

South Center St.

Stringtown Road

ML Michi Lane MN | Mountain Spa MS Main Street

NS

SR

TS

4E

BH Burgi Hill DC Dutch Canyon

HO Homestead MF Midway Farms

CITY.
4. 8' PAVED TRAIL WIDTHS ARE REQUIRED UNLESS APPROVED BY MIDWAY CITY.



